# Irrigation & Hydel Power

#### FATA SECRETARIAT - PESHAWAR

Presented by Awal Hassan Dawar

#### LIST OF COMPLETED DELAY ACTION DAMS IN FATA (FRDP)

SI.	Name of Dam	Dam	Completi	Reservoir	Command	Catchment	Length of
No.		Туре	on Cost	Capacity	Areas	Area (Sq	Dam
				(AF)	(Acres)	Miles)	
1-	Michini Dalay	Concrete	108.382	174.28	120	10.02	306.57 Ft
	action dam, Ekka	Gravity					
	Ghund Tehsil	dam					
	Mohmand						
	Agency						
2-	Yousaf Khel	-do-	88.792	215.45	100	2.05	486.54 Ft.
	Delay action						
	dam, Ghalanai,						
	Mohmand						
	Agency						
3-	Khurshid Delay	-do-	152.56	447.03	425	17.44	268.19 Ft.
	action dam,						
	Lower Prang						
	Ghar, Mohmand						
	Agency						2

#### LIST OF COMPLETED DELAY ACTION DAMS IN FATA (FRDP)

SI. No.	Name of Dam	Dam Type	Completi on Cost	Reservoir Capacity (AF)	Command Areas (Acres)	Catchment Area (Sq Miles)	Length of Dam
4-	Aqrab Dag Delay action dam, Ekka Ghund, Mohmand Agency	-do-	128.263	194.10	225	3.09	438.54 Ft
5-	Khunarai Delay action dam, Mulagiri Khyber Agency	-do-	107.065	119.03	270	3.61	225 Ft

#### LIST OF COMPLETED SMALL DAMS IN FATA


SI.	Name of Dam	Dam	Compl	Comm	Catchme	Spill way	Dischar	Length	Height	Executed by
No.		Type	etion	and	nt Area	Capacity	ge	of Dam	in	
			Cost	Areas	(Sq	(Cusecs)	(Cusecs)	(in Ft.)	Feet's	
				(Acres)	Miles)					
1-	Milward Small	Earth	19.50	250	12.30	3500	1.15	1011	50	FATA Secretariat
	Dam in Khyber	Fill	8							
	Agency									
2-	Maidani Small	-do-	248.1	1100	21.270	9880	10	1062	86	FATA Secretariat
	Dam in Lower		15							
	Kurram									
	Agency									
3-	Kot Ragha	-do-	103.6	500	6.60	5250	10	880	81	FATA Secretariat
	Small Dam in		20							
	Upper									
	KurramAgency									
4-	Marsi Khel	-do-	121.6	350	13.6	15600	2	465	72	FATA Secretariat
	Small Dam in		90							
	NWA									
5-	Mir Kalam	-do-	102.2	375	22.70	18500	3	695	52	FATA Secretariat
	Small Dam in		50							
	NWA									4


#### LIST OF COMPLETED SMALL DAMS IN FATA

SI. No.	Name of Dam	Dam Type	Complet ion Cost		Catchme nt Area (Sq Miles)	Spill way Capacity (Cusecs)	Dischar ge (Cusecs)	Length of Dam (in Ft.)	Height in Feet's	Executed by
6-	Danday Small Dam in NWA	-do-	553.68 0	2000	59.00	42190	7.4	1850	107	FDA
7-	Dargai Pal Small Dam in SWA	-do-	303.97	550	40.00	18400	15	720	77	FDA
8-	Talai Small Dam in Bajaur	-do-	17.540	275	12.45	4000	3	532	50	FATA Secretariat

#### **BENEFITS**

- Storage of flood water in the reservoir of the dam
- Irrigation of Agriculture lands under its command
- Mitigation of flood hazards and gully erosion at the downstream of the dam
- Recharge to ground water aquifer
- Facilities for fish breading and wild life growth.
- A forestation on the adjacent hills.
- Creation of recreational resort for community.
- Employment opportunities for the local Communities of the area.









#### **AQRAB DAGH DELAY ACTION DAM IN MOHMAND AGENCY**



#### **AQRAB DAGH DELAY ACTION DAM IN MOHMAND AGENCY**




## Commanding area of aqrab Dag small Dam



### **AQRAB DAGH DELAY ACTION DAM IN MOHMAND AGENCY**




## KHURSHID DELAY ACTION DAM IN MOHMAND AGENCY




## KHURSHID DELAY ACTION DAM IN MOHMAND AGENCY



## Khurshid Delay action Dam Command area in Mohmand Agency




### MICHNI DELAY ACTION DAM IN MOHMAND AGENCY



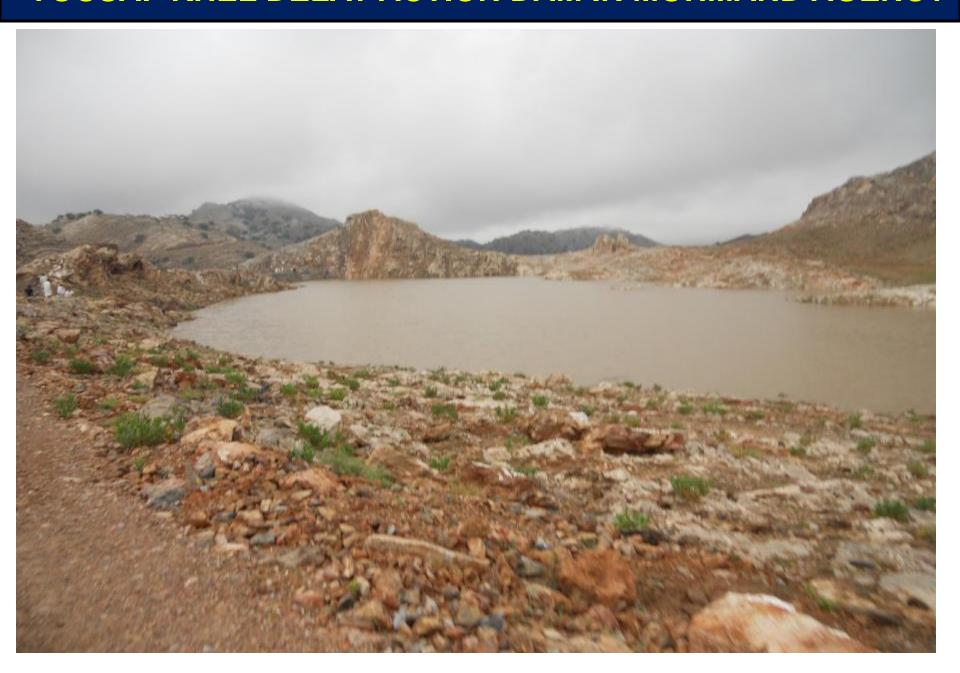
#### Commanding area in Michni Small Dam

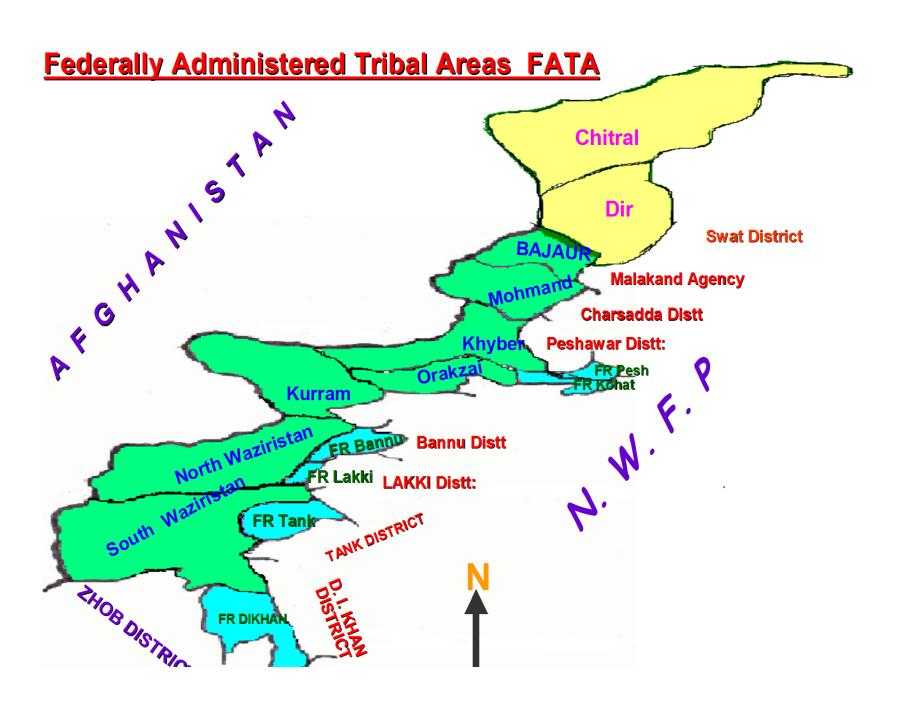


### YOUSAF KHEL DELAY ACTION DAM IN MOHMAND AGENCY



#### YOUSAF KHEL DELAY ACTION DAM IN MOHMAND AGENCY





## Thank you!